GRAYMATICS

COGNITIVE MEDIA PROCESSING

0100000 01001000 0110111

deep sensing at cloud scale

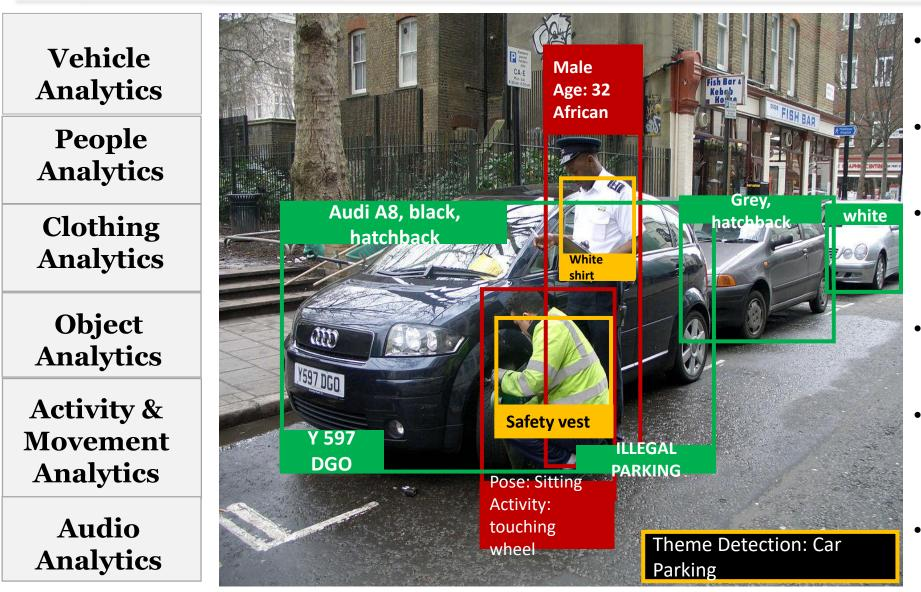
Plethora of CCTV's Installed & Being Deployed in Cities, Retail, Buildings, Enterprise ... value to be fully unlocked

Major growth of IOT/Surveillance products leading to a need for transforming unused data to Actionable Data > 700M CCTV's projected to be shipped in 2019

FOOD MART

G3C.AI

GRAYMATICS G3C.AI UNLOCKS INSTALLED CCTV CONTENT @ MASSIVE SCALE



- Deep Learning models deployed in Dockers
- Dockers optimized for speeds in various ways
- Each docker comprises multiple detectors, classifiers with contextual processing
- Continuous online Learning to future-proof performance
- Tools for extracting massive amount of <u>good</u> training data from videos seamlessly
- Unique platform to handle mobile, internet, CCTV videos

G3C.AI

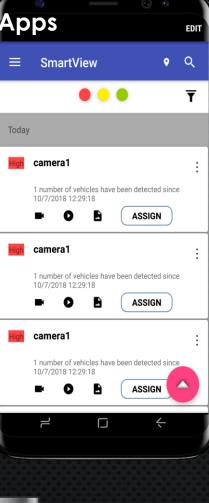
RICHLY FEATURED TOOLS FOR FULL & COMPELLING SOLUTIONS

In the second

Full-Featured Notification Panel ... & Insightful Dashboards ... and Mobile Apps

RAYMATIC Conference Room strucion Detected Fou Locker Room Intrusion Detected Five u Over 100 people has walked into the oom today. 1:00 / 3:50 VIP Section ¥2 [] Intrusion Det Corrido Notification trusion Detected, Female: Likely Age-Intrusion Detected. Five persons Camera Discussion Room Location Entry & Ex Over 100 people has walked i





G3C.AI PRODUCTS & MARKET VERTICALS



Smart Manufacturing

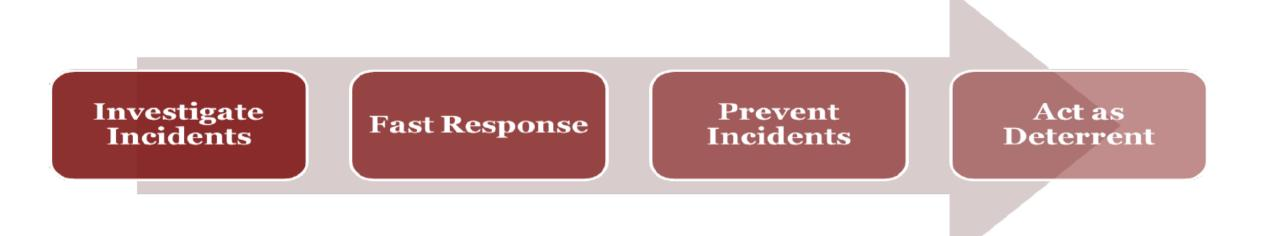
Smart Retail/Enterprise

Project Vision

For a Smart City



- □ Support Police to maintain Law & Order
- □ Act as an aid to investigation
- □ Improve Traffic and urban mobility Management
- □ Help in deterring, detecting and thus dealing with criminal activities



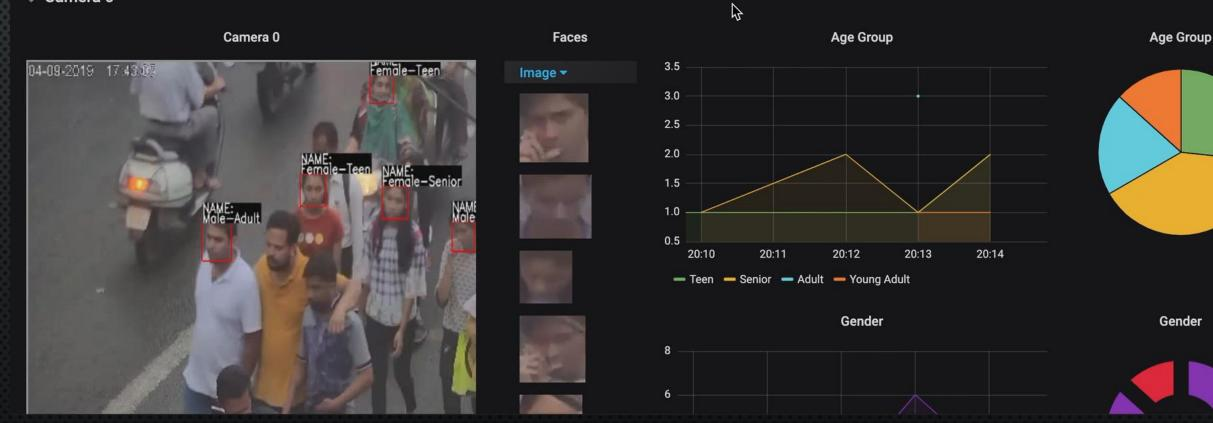


Ţ

FACE ANALYTICS

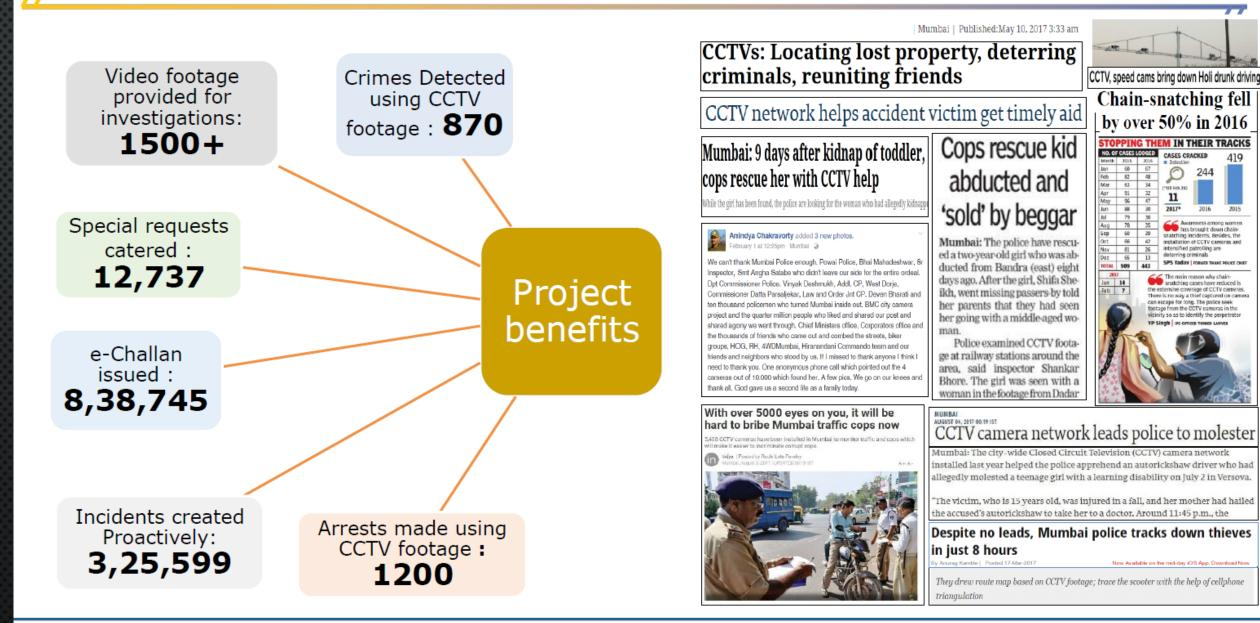
GRAYMATICS

🗸 Camera 0



Outcomes from the project





Unfold blueprint of Smart cities with G3C.AI@DELL

Smart Infrastructur

 \checkmark

 \checkmark

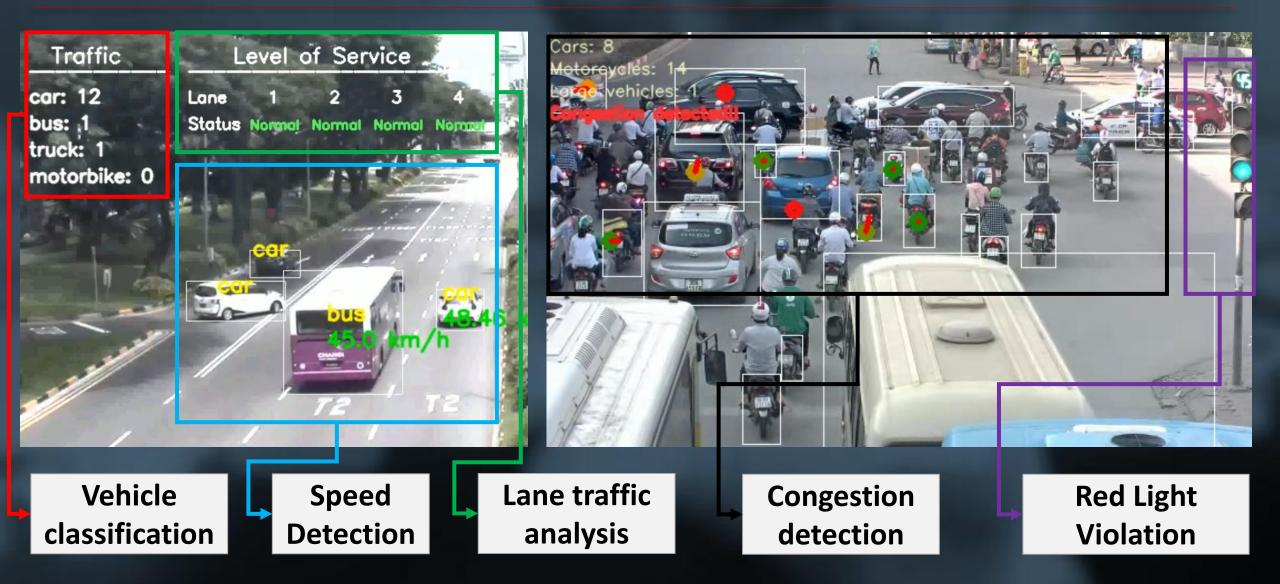
 Traffic flow analysis Vehicle identification

Transport Station Operations & Security

Monitor Parking lots and Elevators in residential blocks

Highway Patrolling

RED LIGHT VIOLATION | SPEEDING | CONGESTION DETECTION | TAIL GATING




MANAGING PARKING SPACE | BOOM BARRIER ACCESS THROUGH ANPR



Automatic boom barrier access through AUTOMATIC NUMBER PLATE RECOGNITION

Number plate detected S EA 32M Access control Logic Access Granted (boom barrier opens) Check available parking spots in **REAL TIME**



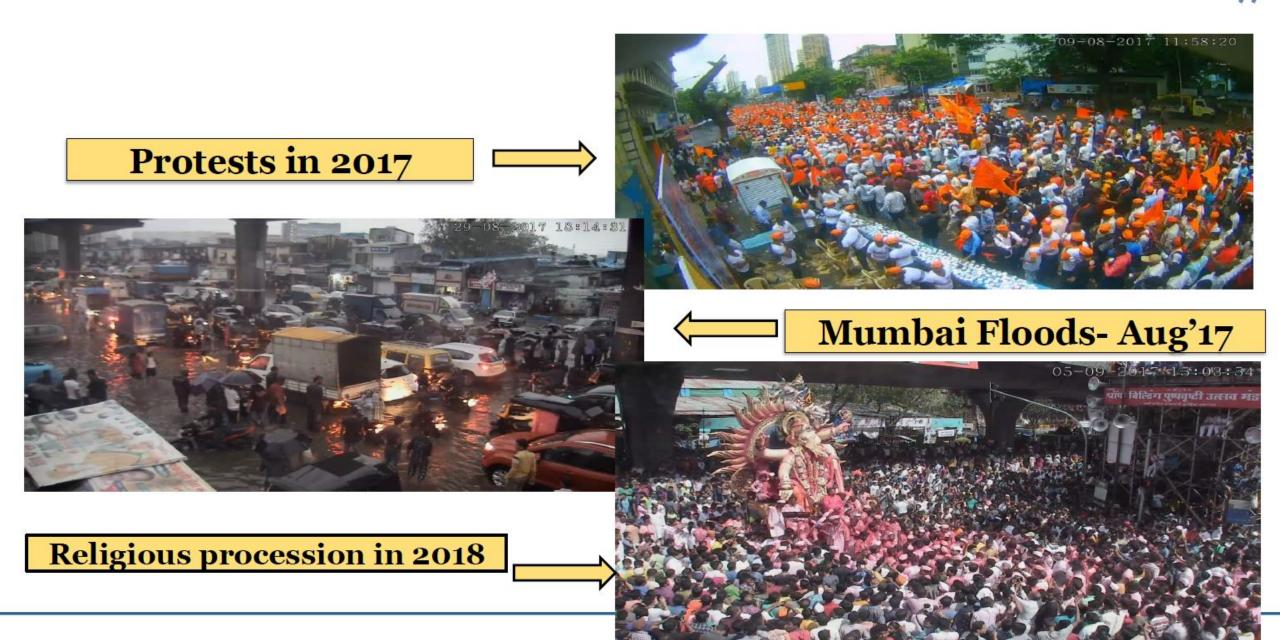
Unfold blueprint of Smart cities with Graymatics

Smart Public Services

- Security Identify suspicious activity ✓ Security — Identify Intrusions, Violence Security — Detect unattended objects ✓ Safety – Worker Safety Compliance ✓ Operations — Detect queue formation
 - Operations Monitor littering

System Benefits





SMART CITY SURVEILLANCE SOLUTIONS

KEEP CITY SAFE BY SPOTTING CRIMINALS AND SUSPECTS ANYWHERE IN THE CITY

Bangkok bomb: Deadly blast rocks Thailand capital

17 August 2015 Asia

< Share



A bomb has exploded close to a shrine in the centre of Thailand's capital, Bangkok, killing at least 19 people and injuring more than 120.

10:20 am - CCTV #23

Bangkok bomb

SCAN through thousands of cameras:

Based on

Clothing attributes:

- Yellow shirt-round collar
- blue shorts-knee length

NARROW DOWN on SUSPECT Based on Facial recognition

FIND HITS

10:30 am - CCTV #30

A Suspect in the Thai Bomb Attack

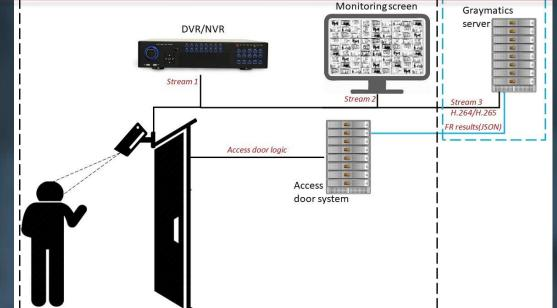
Police circulated images of a man seen in a security video moments before the blast that killed 20 people.




10:35 - CCTV #35

ACCESS CONTROL | LOITERING DETECTION | INTRUSION DETECTION








Automatically unlock door based on facial recognition

Create lists of people to allow/restrict entry into the building

Use Cases



Abandoned Object Detection

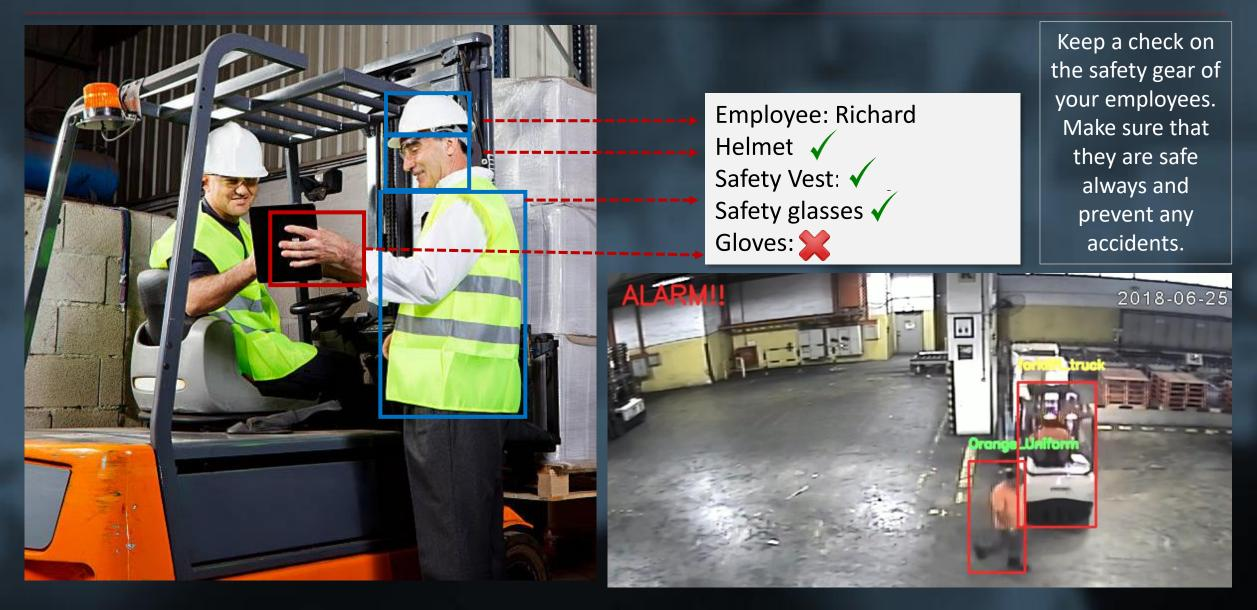
Send alerts when an abandoned object is spotted



Violence Detection

Detect and alert for violence or fighting

IMPROVING WORK PLACE SAFETY & OPERATIONS



Operations — Monitor littering

- Auto triggering alert when roads get littered
- Send personnel to clean the litter
- Identify defaulters through face recognition
- Analyse littering patterns in different areas and times




Unfold blueprint of Smart cities with G3C.Al@DELL

Water Management Monitor Water Levels in tunnels & on roads
 Monitor Drainages and Detect Blockage
 Monitor and Protect Reservoirs

Monitor Drainages and Detect Blockage


• Auto alerting when drainages get blocked





Monitor and Protect Reservoirs

- Auto triggering alert when reservoirs get littered
- Send vessels to clean the reservoirs









Smart City G3C.Al Configuration and Dashboards


Algorithms for Typical Smart-City uses case (Deployed for Medium-sized City in India)

• Traffic Analytics

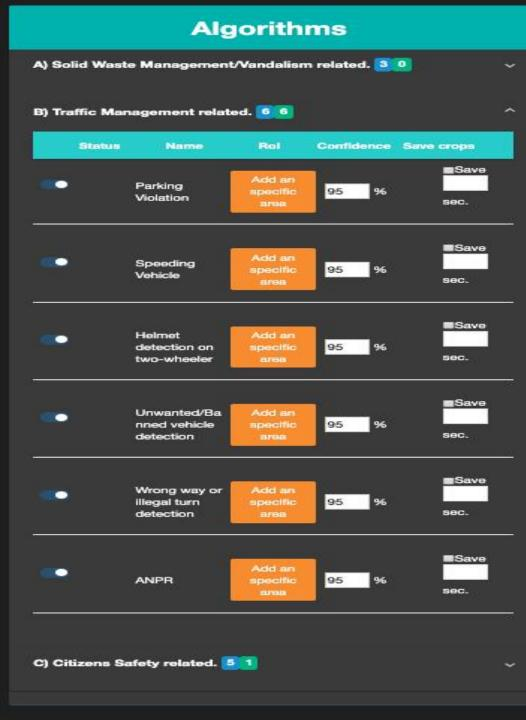
- Vehicle counting & classification
 - Car, Bus, Truck, Motorbike,
- Vehicle Plate Recognition (ANPR)
- Vehicle color/model classification
- Parking Violation
- Wrong way & illegal turn detection
- Unwanted/Banned vehicle
- Speeding
- No-Helmet detection

- Behaviour Analytics
 - Loitering Detection
 - Crowd Detection
 - People running from a key point
 - Person collapsing
- Citizens Safety
 - People Counting
 - Facial Recognition & Demographics
 - Person climbing barricade
 - Fire detection
 - Abandoned object



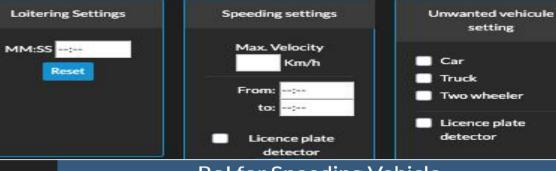


Climbing of barricade Crowd control settings D&C Person Human Quantity of people Animal Age Gender Ethnicity Vehicle Brand Loitering Settings Color Licence plate detector MM:SS -----Reset





Save and back Save info



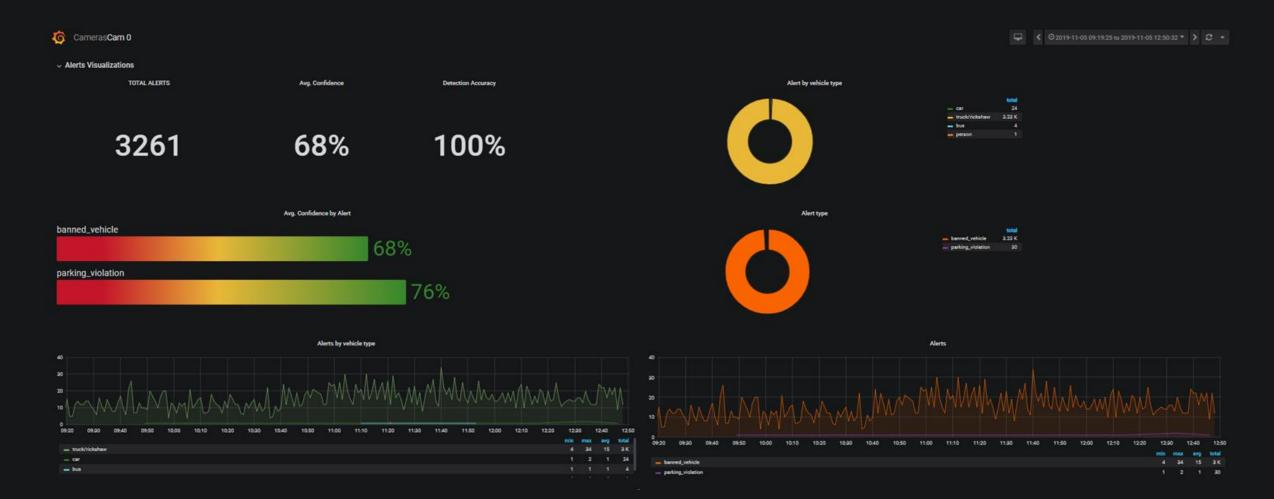
Truck Two wheeler Licence plate detector

Rol for Speeding Vehicle

Confirm area info Undo Clear Remove last Save



Banned Vehicles & Parking Violation



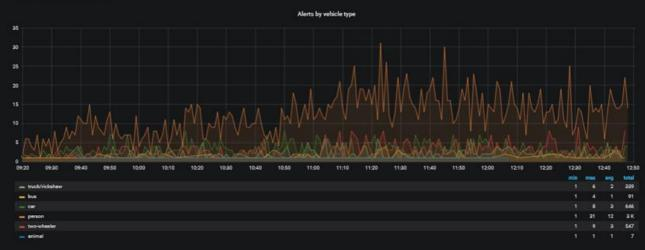
Banned Vehicles & Parking Violation

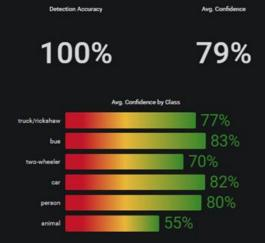


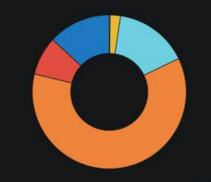
Validation Alert Confide Imag 2019-11-05 09:54:57 banned_vehicle 84% truck/rickshaw Correct Correct 2019-11-05 09:54:54 banned_vehicle truck/rickshaw 2019-11-05 09:54:43 banned_vehicle 86% truck/rickshaw Correct

Classification (vehicle, person and animal)

Classification Visualizations







	total
- enimel	
-bus	
_ CB7	646
E person	2.538 K
truck/rickshew	339
browheeler	547

Classification

Image	Timestamp *	Confidence	Type	Validation
	2019-11-05 10:18:12	89%	person	<u>Correct</u>
	2019-11-05 10-18:12	99%.	cer	<u>Correct</u>
X	2019-11-05 10:18:12	98%	person	Correct

1 2 3 4 5 6 7 8 9

Classification (vehicle, person and animal)

Camera 9



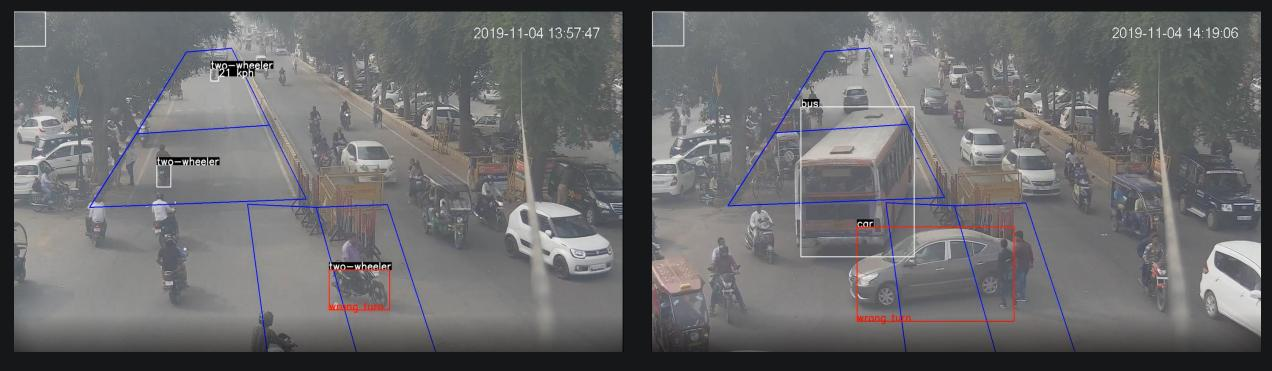
Facial Recognition & Demographics



Wrong turn & Speeding



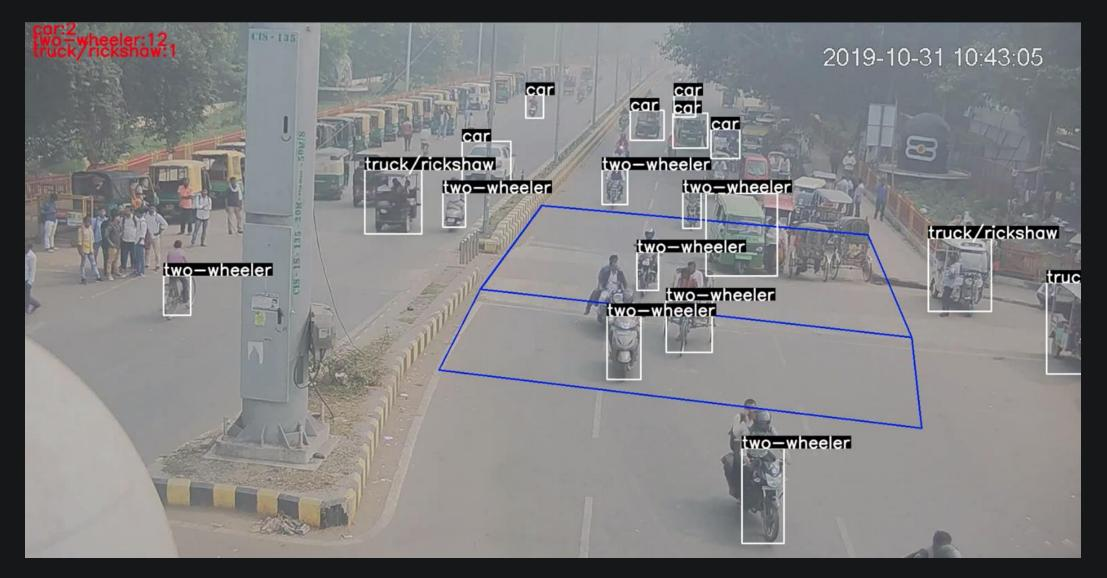
Examples of wrong turn



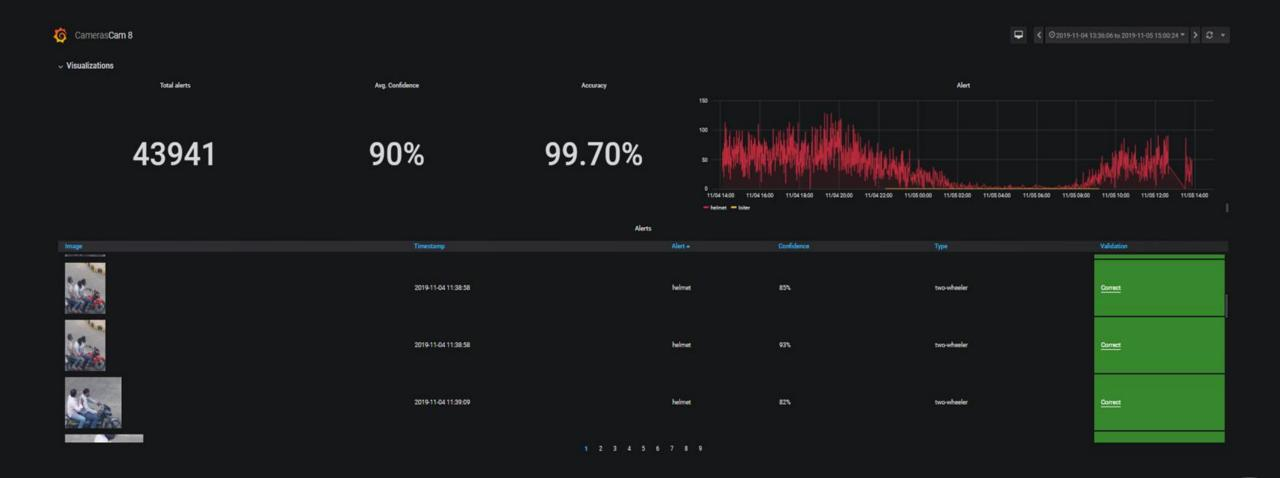
ANPR & Type & Color



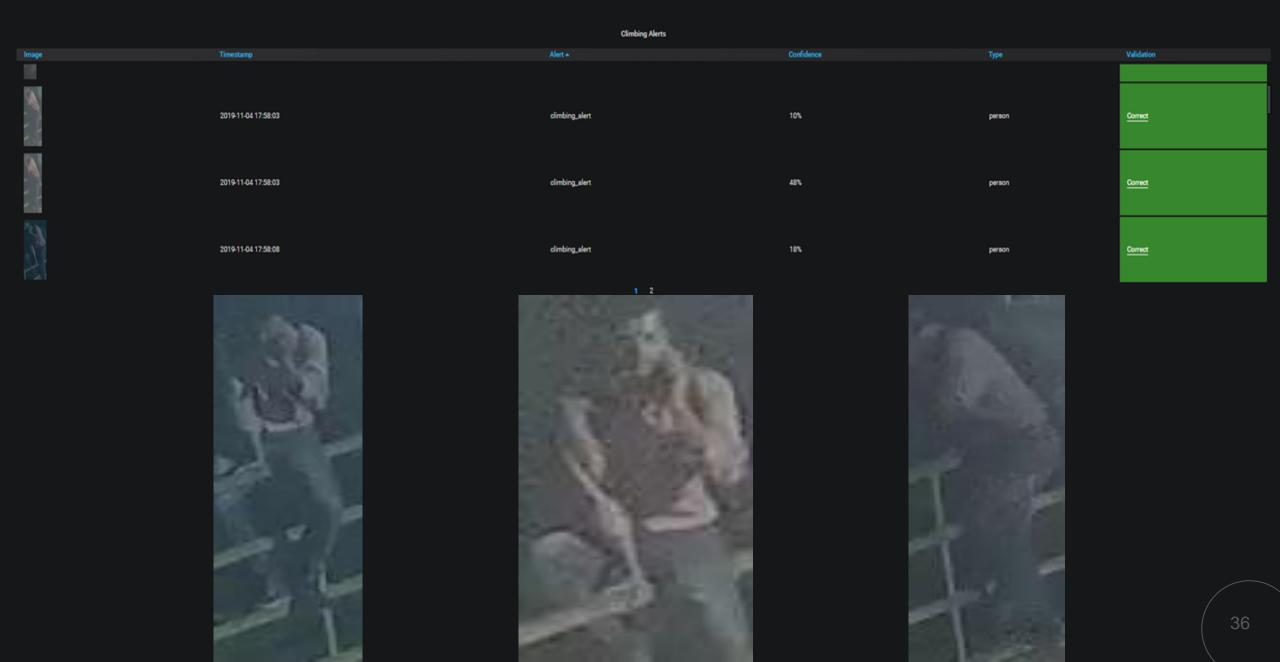
Vehicle counting and classification



No-helmet Detection



Person Climbing Barricade Detection



GRAYMATICS

SEE THROUGH THE CLUTTER