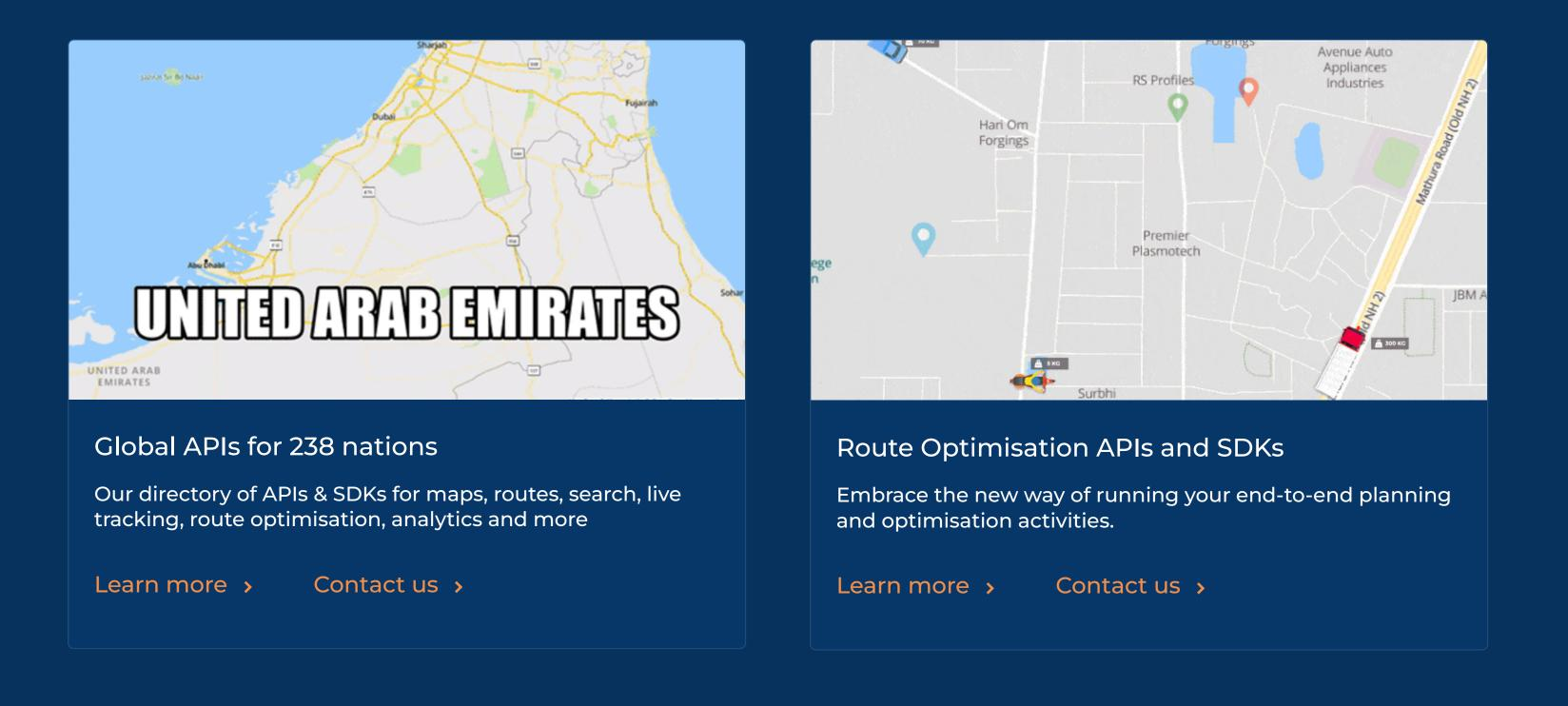


Trusted by developers all over - from budding startups and traditional enterprises to government organisations and global big tech



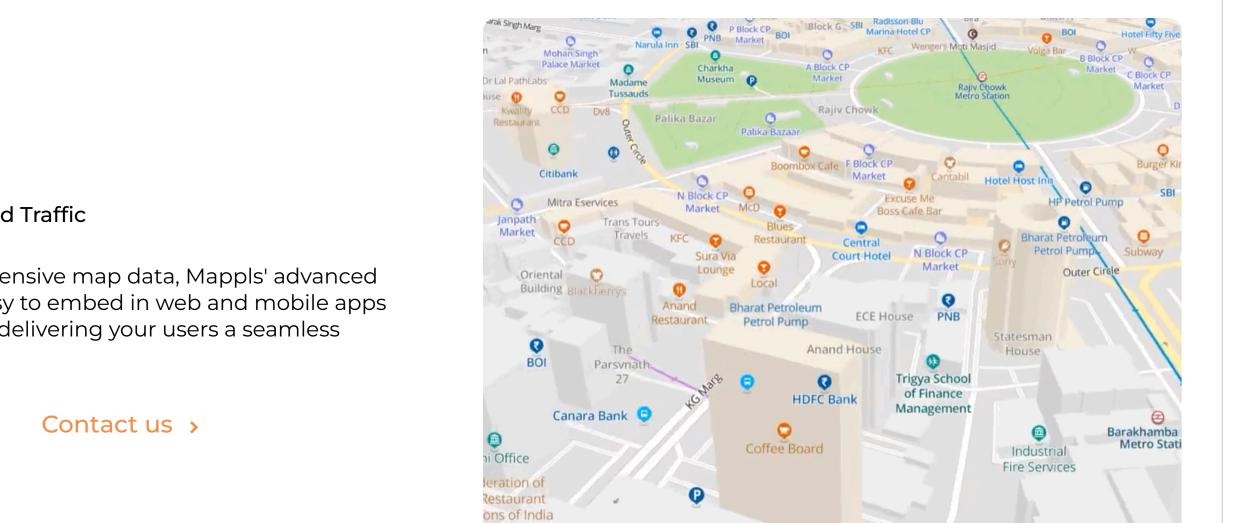
### **New Releases**

Explore the latest additions to our stack of location APIs & SDKs



## Mapping APIs & SDKs

From standard to complex - integrate map, search and routing functions in your app



Maps

SDKs for Maps and Traffic

Built on comprehensive map data, Mappls' advanced map SDKs are easy to embed in web and mobile apps across platforms, delivering your users a seamless map experience.

Learn more >

#### Search & Geocoding

Embed the most relevant and accurate search experiences with our search, geocode and reverse geocode solutions.

Contact us > Learn more >

**Routes & Navigation** 

Solve simple to complex routing problems for fleets, enterprises and users, with the routes & navigation stack

Contact us > Learn more >

#### Navigation SDK

Learn more >

Power your apps with our easy-to-embed SDK for online navigation, 3D maps and live traffic

Contact us >

### Analytics APIs

Geospatial APIs and ready-to-use map data to build advanced location-based applications

#### GIS and Analytics APIs (mGIS)

Geospatial APIs for map visualisations in 2D/3D, geocoding, location search, geospatial analyses, Al-powered image analysis and more.

Learn more > Contact us > Insight

Integrate GeoBI-driven scalable and advanced Business Intelligence that transforms raw data into actionable insights.

Coming soon...

## **Telematics APIs & SDKs**

IoT-driven location & motion sensing, workforce automation capabilities for your app

Mobility & Tracking

Power up your Android or iOS app with live location-tracking capabilities with our IoT & Telematics APIs and SDK.

Learn more > Contact us > Workmate APIs

Provide location intelligence to your field teams by integrating your existing software with Workmate - field force management app.

Contact us > Learn more >

### Mappls Apps APIs & SDKs

Embeddable deep links and easy-to-integrate SDK for maps, search, hybrid navigation and more

#### Mappls App URLs

Embed deep links into your apps (Android, iOS, Web) for search, directions, issue reporting and updated COVID info.

Learn more > Contact us >

#### NaviMaps SDK APIs

Power your Android apps with the fastest, most accurate and fully offline navigation features - 3D maps, house number data, live traffic, voice guidance in regional languages and much more.

Contact us > Learn more >

## **Custom Solutions**

Bespoke solutions for complex business requirements built on our/your location data



We understand enterprises can have specific use cases and requirements that are unique to them. In such cases,



we work closely with you to deliver end-to-end custom solutions built on your data and our location stack.

- Requirement understanding
- Third-party data ingestion
- Tailored solution building

Contact us > Learn more >

## Use Cases

#### Solve for the most common or the most complex use cases for any business setup

Route management Rich routing APIs to create the most economical, fastest, shortest and safest routes	Search on-the-go APIs to enable users to search and navigate to places of interest while on-the-go	Geofence management Create various geofences (polygons, circles, freehand) to analyse, monitor business assets	Contactless KYC Distance Matrix API to validate user filled addresses by checking distance from live location	
locator	Task allocation	Address auto-filling	2-wheeler navigation	Deliv
<b>locator</b> APIs to enable	<b>Task allocation</b> Distance Matrix API to	Address auto-filling Autosuggest API to	<b>2-wheeler navigation</b> Map SDK for	<b>Deliv</b> Build
				Build
APIs to enable	Distance Matrix API to	Autosuggest API to	Map SDK for	Build expe
APIs to enable mers to	Distance Matrix API to efficiently allocate	Autosuggest API to standardise, simplify	Map SDK for smartphone-based	

# Mappls APIs - Better, Easier & Safer

Customisability	Support	Accuracy
Highly configurable to suit use cases.	From in-person to code support. You're covered.	Location bias most relevant then ever.
	6	
Developer-friendly	Privacy	Economical
Easy integration and standard response codes.	High security with 256bit and 2048bit encryption.	Priced woefully short of the performance.

# Free Plan

Now, use our maps to start doing more with location...for absolutely nothing :)

# Free Maps SDK Plan Get free Mappls Maps SDK for all platforms.

Mappls is offering its Maps SDK to qualifying startups and consumer facing app developers for free, in an effort to promote the indigenous developer ecosystem.

Mappls Maps SDK are available for free across:

iOS Android Web

#### Why choose Mappls?

- ⊗ Advanced maps in 2D, 3D, 4D and HD
- 𝔄 The most powerful and granular maps
- 𝔅 Easy-to-integrate with mobile or web apps
- 𝔄 Continuously updated in near real-time

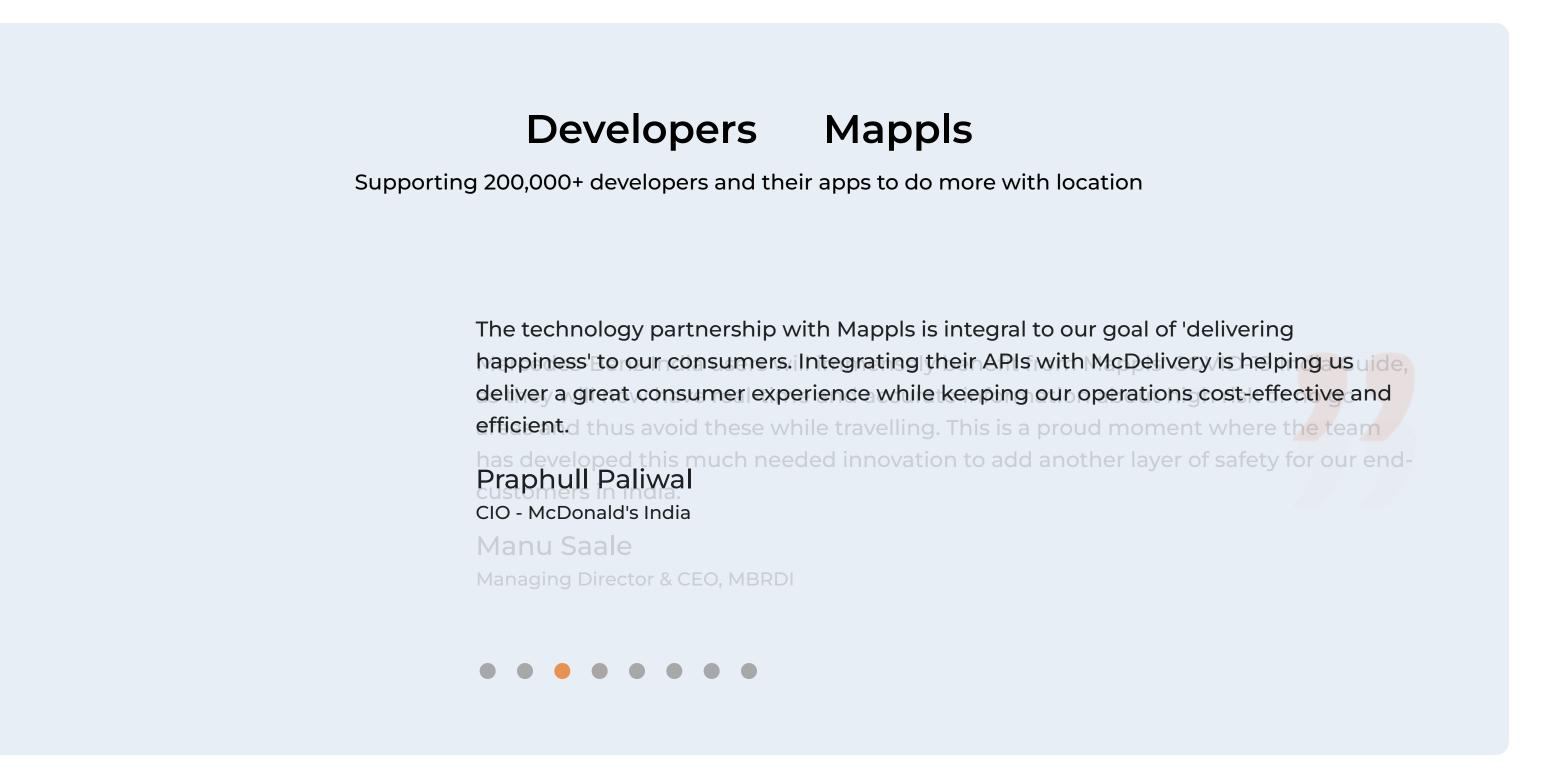
Qualifying\* startups and consumer facing application developers can get Mappls Maps SDK for free, by applying below

Ø Global APIs & SDKs for 238

nations

Apply now

\* Access to free Maps SDK is subject to internal evaluation Note: Fair usage limits apply and plan can change at any time



# Ready to get started?

Create an account or talk to our experts





#### MAPPLS MapmyIndia

C.E. Info Systems Ltd. (Earlier C.E. Info Systems Pvt Ltd.) **CIN:** L74899DL1995PLC065551

The world's most advanced digital maps, geospatial software and location-based IoT technologies, providing products, platforms, APIs and solutions.

#### Contact Us

- 🗹 contact@mappls.com
- & (Business)+91 7829 774 111 (Support)+91 9999 333 223
- $\bigcirc$ Delhi Bangalore Mumbai San Francisco Tokyo

#### Newsletter

Enter your email address

By signing up for our newsletter, you consent to our **privacy** policy.

 $\succ$ 

Map and Data	APIs and SDKs	GIS, Analytics, and AI	IoT and Automation	Navigation and Mobility
Map Data	Map APIs and SDKs	mGIS	IoT & Telematics Solutions	NCASE Automotive Suite
Geo-demographic Data	Combat Covid APIs	Geospatial and Analytics	InTouch Platform	NaviMaps
RealView	InTouch SDK	Skydnn	Workmate	Mappls App
Map Portal	Workmate APIs	Insight	Hardware & Sensors	Mappls Gadgets
Mappls Pin	RealView APIs			Navigation SDK
HD Maps	GIS and Analytics APIs			Traffic Al
	AI APIs			
Solutions	Consumer	Developers	Company	Resources
Enterprise	Map portal	Documentation	About Mappls	Partners
Automotive	Mappls App	COVID-19 info	Partner program	Careers
Government	Mappls Gadgets	Migrate to Mappls	Customers	Newsroom
	Mappls Pin	GitHub	Blog	Awards & Accolades

CSR@mappls

f in Ċ Y