



83 Applications Across 12 Industries

The Problem

INDIVIDUAL SCALE (10's Missions)





PLAN AT SITE



PILOTS, MANUAL FLIGHT



SD CARDS, EMAIL, DROPBOX



INDUSTRIAL SCALE (1000's Missions)





GLOBAL TEAMS

DISTRIBUTED ROLES FRANCHISE, SP



COMPLEX

PILOT SCARCITY

VARIED COMPLIANCE



DATA DELUGE

UPLOAD, CLASSIFY CATALOG, SHARE



















Introducing DroneInch

Industry's Only Automation Software for End-to-End Global Drone Operations



✓ SCALE PLANNING

Available on the App Store

(10's to 100's Missions/day)



Global Remote Teams

Outlook Style, 7 Mission Types

Contract / Franchise / SP Models

SIMPLE OPERATIONS
(NO Need for Expert Pilots)

O AUTO

Weather

Compliance

Authorization

1001 SAFE

One-Touch
Software NOT Human
Terrain Aware

SWIFT ANALYSIS
(In Hours Not Days)



Upload, Classify Export TIFF,PNG,...



Orthomosaics NDVI, DSM, Volume Point Cloud, 3D SEAMLESS COLLABORATION (Globally Distributed Operations)





Annotate, Approve, Workflows

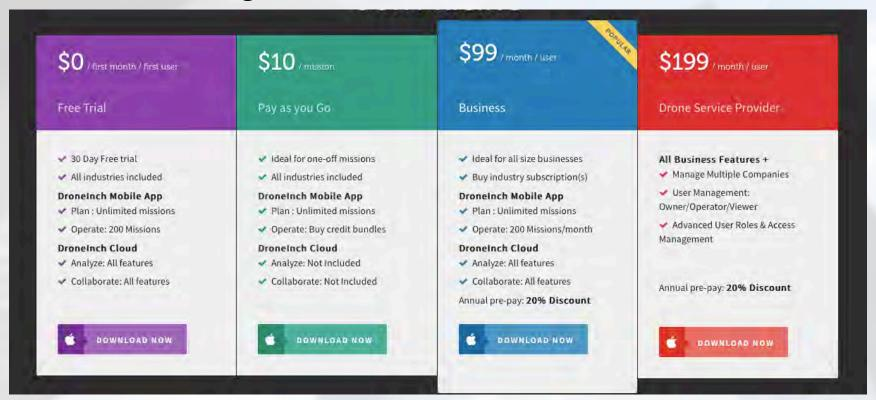


Flight, Service, Insurance Logs



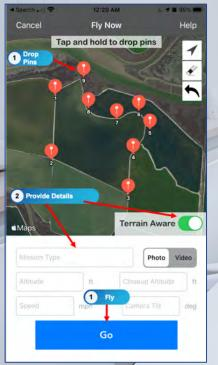
Admin / Operator / Viewer Roles

Current Pricing



Premium Priced Analysis Package in Yr. 2

Scale Planning



Remote Flight Planning



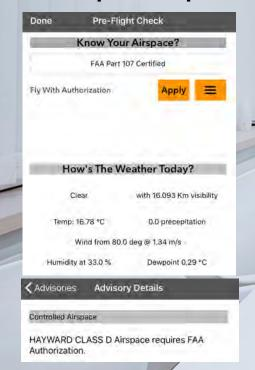
Mission Scheduler



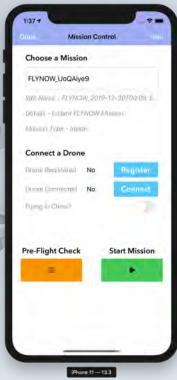
Live Video and Flight Path View

Plan thousands of flights remotely

Simple Operations



Preflight checklist



One-touch flight



Automated hands-free flight

Swift Analysis




Volume, Area and Distance Measurements using 3D model



Site Inspection using Orthomosaic maps



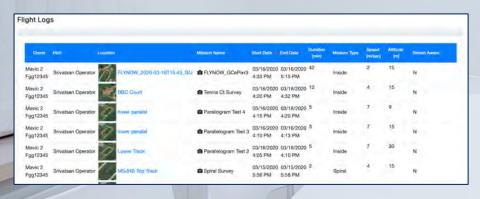
Plant Health using NDVI index



Topography using Digital Surface Models

Analyze data using Al-powered analytics engine

Seamless Collaboration





Realtime Flight and Maintenance logs

Annotate images and Drive task workflows

Collaborate across global stakeholders using annotation and task workflows

What You Can Do In Agriculture



Production

Woder Deficit

Veg. Index Maps*
Plant Growth

Crop







Inspect Fields

Veg. Index Maps*
Plant Growth
Field Uniformity
Zonation map*
Prescription map*

Crop damage Erosion studies Water Pooling

Vegetation trends Irrigation model

Cattle counting Fruit ripening*









What You Can Do In Construction



Planning & Design **Digital Twin Document Project**



Earthworks

Calculate cut & fill * Haul Cost Estimate*



As-Built Monitoring 2D/3D Aerial Update



Asset Tracking Asset Monitoring




3D point clouds* BIM Workflows* Clash Detection*








What You Can Do In Real-Estate



Roof Inspection
City Planning



Aerial Views



Site Security



Asset Tracking



Redevelopment Permits

What You Can Do In Mining



Site Development 2D Orthomosaic 3D Models*



3D Models*
Permit Photography



Size*
Composition



Equipment status
Production Forecast
Lost Equipment



Accident Survey Environment Regeneration

What You Can Do In Public Safety




Accident Model*
3D Crime Scene
Measure Distance
Spill Investigation



3D Map Survey Food Drop Rescue Operations



Fire Investigation
Heat Maps
Response Planning
Team Safety



Security Planning Reconnaissance Live View




Hiker Safety
Traffic Update





What You Can Do In Utilities



Linear Asset Mgmt. Repair Prioritization Measure Radiation



Site Security
Fault Detection



Asset Digitization
Asset Classification*



* Requires Third-party Analysis

Line/site Checks

HV Construction Vegetation Growth

HV Line Survey





Programes Time party Thanysis

What You Can Do In Oil & Gas




Site Selection



Employee Safety Site Safety



Remote Sites **Drilling Operations**



Inventory Tracking Pipeline Integrity



Environment Survey

What You Can Do In Transportation



Site Survey Monitor Yards



Rail Integrity
Emergency response



Asset Tracking
Asset Classification*



Remote Tollgates

Our Winning Formula

























Drone Flight Automation

Srivatsan Desikan, Founder & CEO srivatsan@droneinch.com, +1 408 250 0841